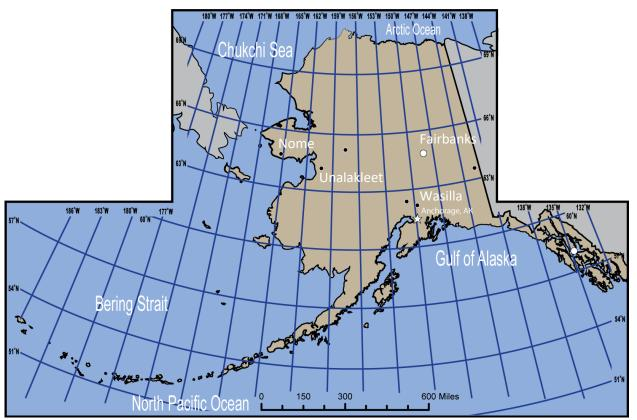
Name _

Date _____

Latitude and Longitude of Iditarod

Use the map of Alaska to answer the questions about latitude and longitude.



I.) The Iditarod ends in Nome, AK. What is the longitude of Nome? .

2.) Which city is located at 61.5°N and 150°W?

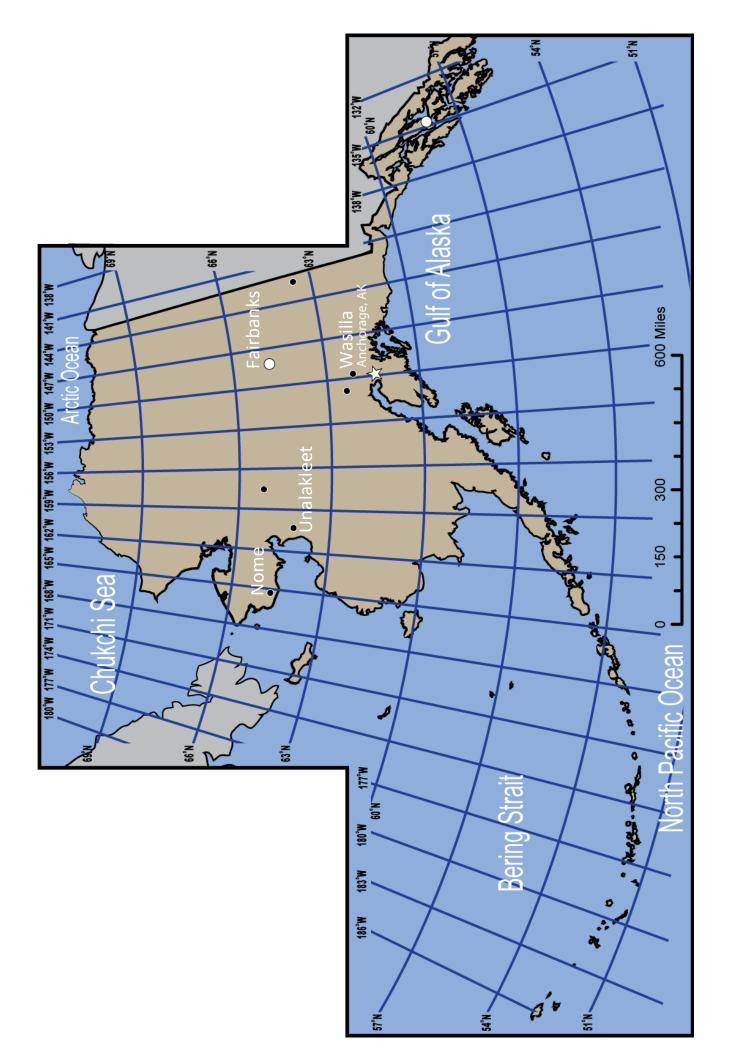
3.) In 2015 and 2003 the race began in Fairbanks, AK. What is the longitude of Fairbanks? _____

4.) Unalakleet is located at mile 777 of the race. What is the latitude and longitude of Unalakleet?

5.) The ceremonial start of the Iditarod takes place on the first Saturday of March in Anchorage, AK. What is the longitude of Anchorage? _____

6.) The official start of the Iditarod is in Willow, AK. Willow is located at 62° N and 151° W. Circle Willow on the map above.

7.) Iditarod Headquarters is located in Wasilla, AK. What is the longitude of Wasilla?



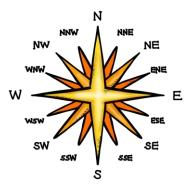
Name __

Date _____

Denali National Park: Map Skills

Use the map of Denali National Park to answer the questions below.

I.) List four places the map key can help you locate.



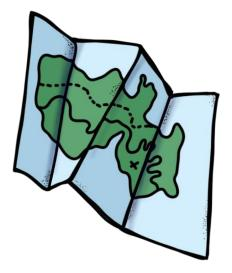
2.) What mountain range runs through Denali National Park?

3.) Imagine you are at the Main Visitors Center. What direction would you travel to go to Wonder Lake campground?

4.) List two campgrounds you can stay at while visiting Denali National Park.



5.) Name two other features that you find helpful on the map.



Clip Art and Font Credit:

