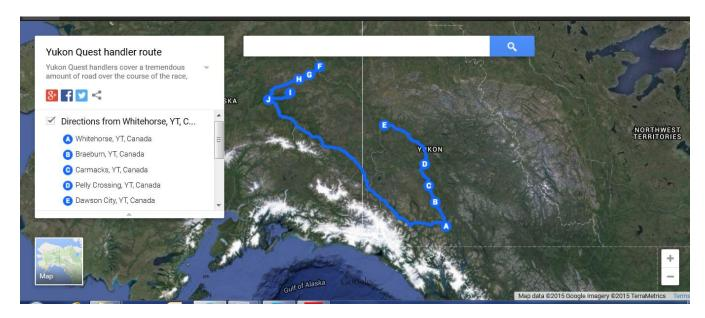
Handler Driving Route Yukon Quest

https://www.google.com/maps/d/viewer?mid=z07hv5_kKF2s.kutDrsudWJdk

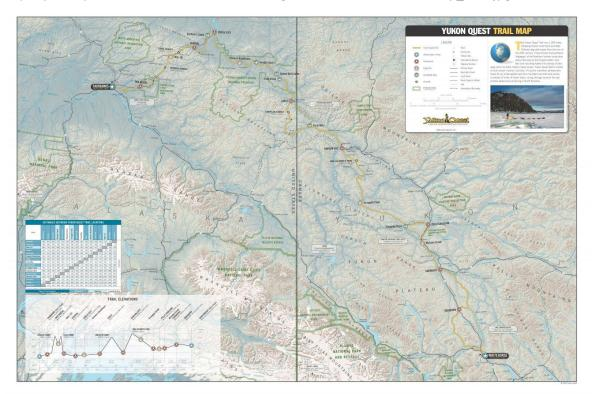


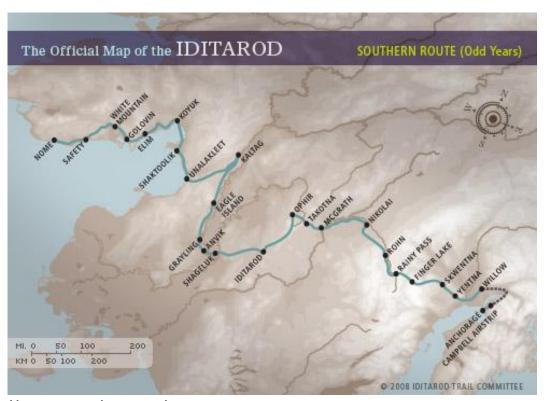
DIRECTIONS FROM WHITEHORSE, YT, CANADA

- A Whitehorse, YT, Canada
- **B** Braeburn, YT, Canada
- C Carmacks, YT, Canada
- **D** Pelly Crossing, YT, Canada
- E Dawson City, YT, Canada
- F Circle, AK, United States
- **G** central, Alaska (per original map)
- **H** Chatanika, AK, United States
- I fairbanks, alaska (per original map)
- J Fairbanks, Alaska, United States

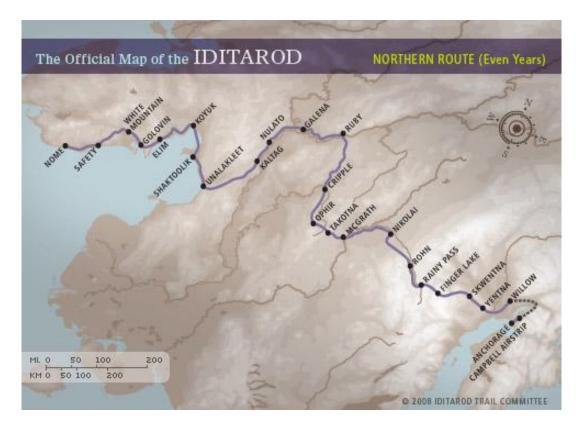
Yukon Quest Trail Map, musher route

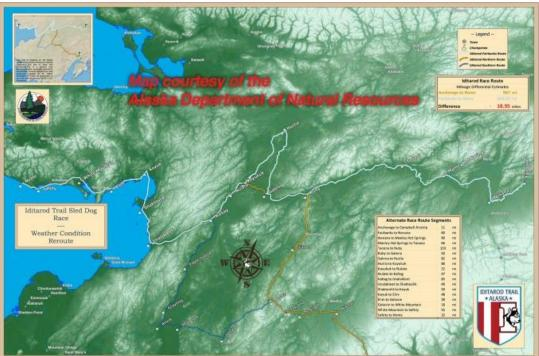
http://yukonquest.com/sites/default/files/images/2009%20YQTrail%20Map_final.jpg





http://iditarod.com/race-map/ 2.25.2015





http://iditarod.com/race-map/ 2.25.2015



The Iditarod Trail begins in Seward and ends in Nome. The section of the trail the race uses runs between Anchorage and Nome. Note that there are no roads connecting Anchorage to villages in the Interior of Alaska. When mushers leave the Willow area at the re-start, they've left the road system. Willow is between Wasilla and Talkeetna, on the road system. How is this race route different from the Yukon Quest route?